

INTELLEX GIS is a powerful exploration based tool for use within ESRI's ArcMap® Application. This tool represents а collaboration of software intelligence and database management put forth by Energy Graphics over the past thirty years. INTELLEX GIS offers ArcMap users the ability to utilize a wide range of custom tools built especially for the petroleum industry. This application brings the robust mapping functionality, industry known and accepted database management tools, and user-friendly interface of the Energy Graphics, Inc. INTELLEX Exploration System directly in ArcMap.

Interpretation

IGIS allows users to make advanced queries, build sophisticated maps, manage multiple data sets, and import & export data, all within a user friendly "point and click" environment. Energy Graphics, Inc.

6102 Milwee ST., Ste M Houston, TX 77092 USA

Phone: 281-558-2061 Fax: 281-558-7340 E-mail: sales@energygraphics.com

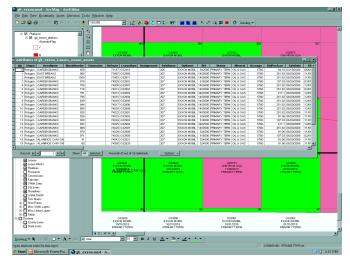


Major Program Features

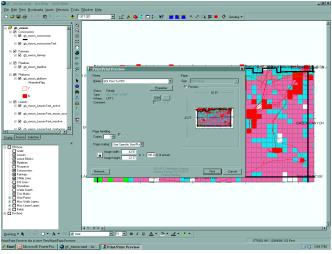
- User friendly Detailed Base mapping
- Output functions Formatted reports, List reports
- Export functions Shape files, CGM, DXF, Excel, Geoframe, Geoquest, Landmark, SMT
- Color Lease Map up to 40 Colors
- Detail select options for mapping and list reports
- Advanced data access perform detailed
- Graphics Edit tools Add, edit, move text, lines on maps
- Integrate & Update Add data to existing projects (MXD)

Included Databases

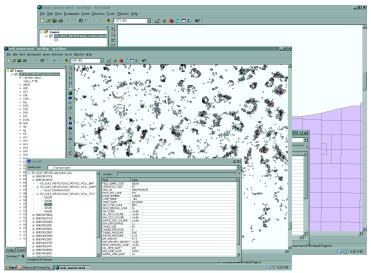
Gulf of Mexico Lease Blocks Area Boundaries, Royalty Relief Zones, Shoreline, 3-mile and 8-G line. **Energy Graphics Well Database Energy Graphics Lease Information** Active Lease images, Non required images **Energy Graphics Bid History** Water depths and shipping lanes **Gulf of Mexico Field Definitions Energy Graphics Pipelines** Gulf of Mexico APD's, Plans, Permits Gulf of Mexico Production, Completions, Tests Gulf of Mexico Planning Area Boundaries Gulf of Mexico Units, Prospects, Platforms Gulf of Mexico MMS Directional surveys Gulf of Mexico Well Log images (tiff) **Energy Graphics Velocities** Louisiana State Wells, Leases Louisiana State Township, sections, culture



Inspect Data with INTELLEX Tools



Multiple Output Options



Optional SDA Formatted Energy Graphics Data